RECEIVED

SEP 0 2 2014

March 14, 2013

Recording Requested By and When Recorded Return to:

DEPT, OF ENVIRONMENTAL QUALITY WASTE PROGRAM

478335

SPACE ABOVE THIS LINE FOR RECORDERS USE ONLY

ENVIRONMENTAL COVENANT

THIS PROPERTY IS SUBJECT TO AN ENVIRONMENTAL COVENANT GRANTING ACCESS AND IMPOSING ACTIVITY AND USE LIMITATIONS PURSUANT TO THE UNIFORM ENVIRONMENTAL COVENANTS ACT, IDAHO CODE § 55-3001, et seq.

This instrument is an Environmental Covenant executed by <u>American West Bank</u> (hereinafter "Grantor"), the United States Environmental Protection Agency ("EPA"), the Idaho Department of Environmental Quality ("Department") and the City of Pinehurst ("Holder") pursuant to Idaho law including but not limited to the Uniform Environmental Covenants Act, Idaho Code §§ 55-3001 through 3015.

Property. This Environmental Covenant concerns a part of real property located in a portion of Section 5, Township 48 North, Range 2 East, Boise Meridian, in the City of Pinehurst, Shoshone County, Idaho (hereafter referred to as "the Property"). The subject property is also known as Tax Lot G035000J005A as shown on Instrument No. 477071. The portion of the Property that is affected by this Environmental Covenant is legally described in the attached Exhibit A. Grantor hereby represents and warrants to the other signatories to this instrument that he/she is the sole owner of the Property as of the date this instrument is executed, holds fee simple title to the Property, and has the power and authority to enter into this instrument.

Reason for Activity and Use Limitations. Historic mining activity in the Coeur d'Alene Basin (hereinafter "Basin") has left residual contamination throughout the communities and flood plains of the Basin. Pursuant to CERCLA, EPA and the Department have been implementing remedies throughout the Basin designed to protect human health and the environment. Certain aspects of these remedies are threatened by the potential for recontamination due to uncontrolled flooding. During these events, contaminated sediments from un-remediated areas may be deposited in already cleaned properties necessitating further remedial actions. This instrument is necessary because the EPA and/or the Department have implemented remedies on the Property or other parcels of property in the vicinity. This instrument ensures EPA and the Department necessary access and requires that activities on the Property protect and do not interfere with remedy protection features on the Property that have been implemented.

<u>Name and Location of Administrative Record</u>. A copy of the administrative record for EPA decision-making at the Bunker Hill Mining and Metallurgical Complex Superfund Site (which includes the Property) can be found at the Molstead Library, North Idaho College, 1000 Garden

Avenue, Coeur d'Alene 83814 or Superfund Records Center, EPA Region 10, 1200 Sixth Avenue (Suite 900), Seattle, Washington 98101.

× a

Access and Activity and Use Limitations. By acceptance and recordation of this Environmental Covenant, Grantor and any successor in interest with respect to the Property, are hereby restricted from using the Property, or any portion thereof, now or at any time in the future, as specifically set forth below unless such use has been expressly approved in writing by the Department:

- **1.** <u>Access.</u> A right of access is granted to the Department and EPA, their respective contractors and third parties authorized by them for the purpose of the remedy protection work, and as necessary to ensure continued maintenance and repair of the work, as described in Exhibit "C" together with all necessary fixtures and appurtenances "facilities" on, over, across and under the Property described in Exhibit "A" at the location shown on Exhibit "B". Holder, its contractors and third parties authorized by it shall have a perpetual right of access necessary to perform maintenance and repair of facilities constructed under this agreement.
- 2. <u>Activity and Use Limitations.</u> By acceptance and recordation of this instrument, Grantor, and any successors in interest with respect to the Property, are hereby restricted from using the Property, or any portion thereof, now or at any time in the future, in a manner that will materially interfere with or adversely affect the integrity or protectiveness of the remedy protection measures taken on the Property and as described in Exhibit C, unless such use has been expressly approved in writing by the Department.

<u>Grantor's Use of the Property.</u> Except as provided herein, Grantor reserves the right to the use and enjoyment of the Property subject to this Environmental Covenant, but such use shall not conflict or interfere with the Department's, EPA's or the Holder's rights herein granted.

Duration, Amendment and/or Termination by Consent. This Environmental Covenant shall be perpetual and may only be amended or terminated pursuant to Idaho Code §§ 55-3009 and 3010. Except for an assignment undertaken pursuant to a governmental reorganization, assignment of the Environmental Covenant to a new Holder is an amendment requiring consent.

Recording/Filing. This Environmental Covenant, once fully executed, and any amendment or termination of the Environmental Covenant, shall be recorded for the Grantee by the Department in the county recorder's office of every county in which any portion of the Property subject to the Easement and Environmental Covenant is located. Upon receipt of the copy of the recorded Easement and Environmental Covenant, and any amendment or termination therein, the Department shall post the copy of the fully executed instrument in the Registry as required by Idaho Code § 55-3012(1).

<u>Partial Invalidity</u>. If any portion of this Environmental Covenant or terms set forth herein is determined to be invalid for any reason, the remaining portion shall remain in full force and effect as if such invalidated portion had not been included herein.

No Third-Party Beneficiaries. There are no intended third-party beneficiaries, and the parties hereto expressly disclaim any unintended third-party beneficiaries to this Environmental Covenant or any part hereof.

478335

Effective Date. The effective date of this instrument shall be the date the fully executed Environmental Covenant is recorded at the county recorder's office.

Signature and Acknowledgments


By: Michael E. Koch, Executive Dice President American West Back Grantor/ Property Owner

)ss.

STATE OF OREGON COUNTY OF Jackson

On this 29th day of ______ May, 2014, before me, a Notary Public in and for said State, personally appeared, Michael E. Known or identified to me to be the Greative Resid and person whose name is subscribed to the within instrument, and acknowledged to me that she Amukst. Bank executed the same.

In witness whereof, I have hereunto set my hand and affixed my official seal the day and year in this certificate first above written.



Notary Public for the State of Oregon Residing at: Medford, OR My Commission Expires: Sep 3, 2016

Dated, <u>May 29</u>, 2014.

Holder

By: Mayor, City of Pinehurst

STATE OF IDAHO)ss. COUNTY OF Shoshone

On this 25 day of July, 2014, before me, a Notary Public in and for said State, personally appeared Jay Huber, known or identified to me to be the Mayor of the City of Pinehurst, ID whose name is subscribed to the within instrument, and acknowledged to me that he executed the same.

In witness whereof, I have hereunto set my hand and affixed my official seal the day and year in this certificate first above written.

Notary Public for the State of Idaho Residing at: _________, ID My Commission Expires:________2/2/6/2016

Dated, July 5, 2014.



))ss. 478335

IDEQ By: Curt Fransen, Director

STATE OF IDAHO COUNTY OF

On this <u>24</u> day of <u>July</u> 2014, before me, a Notary Public in and for said State, personally appeared, Curt Fransen, known or identified to me to be the Director of the Idaho Department of Environmental Quality and whose name is subscribed to the within instrument, and acknowledged to me that he executed the same.

In witness whereof, there hereunto set my hand and affixed my official seal the day and year in this certificate first above written.

.1115572. Dated, 2014.

Notary Public for the State of Idaho Residing at: Innipol , ID My Commission Expires:

EPA By: Richard Albright, Director Office of Environmental Cleanup

) ss.

)

STATE OF WASHINGTON

COUNTY OF KINS

On this <u>1010</u> day of <u>2010</u>, 2014, before me, a Notary Public in and for said State, personally appeared, Richard Albright, known or identified to me to be the Director of the Office of Environmental Cleanup, Environmental Protection Agency Region 10 and whose name is subscribed to the within instrument, and acknowledged to me that he executed the same.

In witness whereof, I have hereunto set my hand and affixed my official seal the day and year in this certificate first above written.

Notary Public for the State of Washington Residing at: Washington My Commission Expires: 10-1006

Dated, Q 2014.





www.terragraphics.com

EXHIBIT A LEGAL DESCRIPTION FOR

An Environmental Covenant and Access Agreement for Construction and Maintenance Purposes

All that real property being a portion of the Southwest Quarter (SW⁴) of Section 5, Township 48 North, Range 2 East, B.M., in the City of Pinehurst, Shoshone County, Idaho, contained within a strip of land described as follows:

The northwesterly twenty feet (20.00') of Lots 5 and 6, Block J of Gibson Townsite, First Addition (as shown on that plat recorded as Instrument No. 149053 with the Shoshone County Recorder). This strip adjoins the southeasterly right-of-way line of 'D' Street as shown on said plat.

Contains 2,000 square feet (0.046 acres), more or less.

Bearings shown are grid bearings based on the Idaho State Plane Coordinate System (West Zone), NAD83 (2011); distances shown are ground.

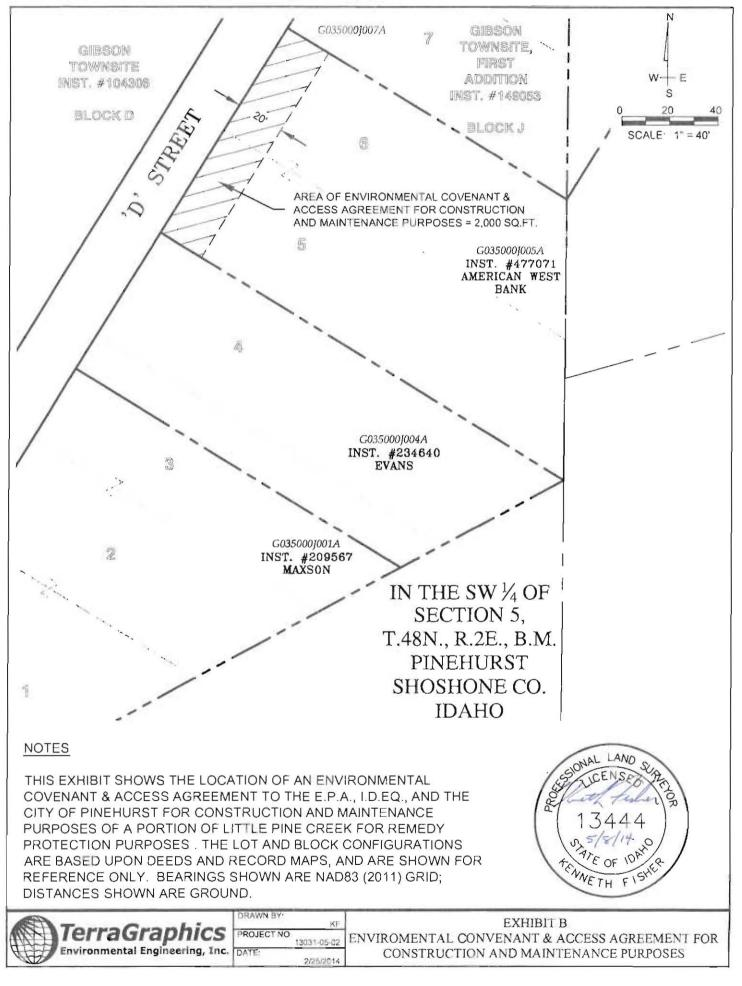
(Affects Tax Lot G035000J005A)




Kenneth Fisher, P.L.S.

Date

Principal 108 West Idaho Avenue Kellogg, Idaho 83837 (208) 786-1206 (208) 786-1209 (fax) Offices also in: Boise, ID Helena, MT Deer Lodge, MT Las Vegas, NV Corporate 121 South Jackson Street Moscow, Idaho 83843 208-882-7858 208-883-3785 (fax)





K DN	EXHIBIT C: SOUTH REACH SECTION 3	SHEET NAME:	C6
		DATE: 5/5/2	014
		PROJECT NO: 13031-05-0	2-02
		ENVIRONMENTAL COVENANTS	

•